



• 4

.







.

{· ·

1

۶ .



The Klondike a souvenir



GEO. G. CANTWELL, Photographer and Taxidermist

PUBLISHED BU RUFUS BUCK, M. E., Member American Institute Mining Engineers

General Agents

For sale at all the principal stationers

B. T. CARR, Seattle THOMAS CANTWELL, Payallap, Wash.

Mail orders promptly atter











SKAGUAY AT THE HEAD OF LINN CANAL, ALASKA, THE TERMINUS OF THE WHITE PASS AND YUKON ROUTE THE SCENIC RAILWAY OF THE WORLD



THE SUMMIT, ON THE WHITE PASS AND YUKON ROUTE - DIRECT ROUTE TO KLONDIKE AND ATLIN GOLD FIELDS - 2885 FEET ELEVATION IN NINETEEN MILES



WINTER SUN - DAWSON





MEMORIES OF THE SPRING OF 1898 - RUSH TO THE KLONDIKE - HARDSHIPS NOW FORGOTTEN, AS ONE TRAVELS IN THE



WHITE PASS COACH - THE CANTELEVER BRIDGE ON THE WHITE PASS AND YUKON ROUTE - OVER THE PASS IT WAS AN EASY DESCENT TO LAKE BENNETT



THE EARLY PIONEERS CAMPED AT LAKE BENNETT, BUILT THEIR BOATS AND PREPARED TO FLOAT DOWN RIVER TO DAWSON



MANY GOT "COLD FEET" AND TURNED BACK; THE STRONG-HEARTED ONES EMBARKED FOR DAWSON



TRIALS WERE NOT OVER -- UNFORESEEN STORMS WRECKED MANY ON THE LAKES -- MILES CANYON AND WHITE HORSE RAPIDS HAD TO BE RUN



THE WHITE PASS RAILROAD HAS BANISHED ALL THESE TERRORS AND NOW CONNECTS WITH THE RIVER STEAMERS AT WHITE HORSE, 370 MILES FROM DAWSON



E STEAMER LEAVING WHITE HORSE RUNS FIFTEEN MILES DOWN THE FIFTY-MILE RIVER TO LAKE LE BARGE WHICH IS SINTY MILES LONG. LE BARGE IS SURROUNDED BY VERY PICTURESQUE SNOW-CAPPED MOUNTAINS



LEAVING THE LAKE THE STEAMER GLIDES CAUTIOUSLY INTO THE THIRTY-MILE RIVER. A SWIFT AND DANGEROUS WATER, THE SCENE OF MANY WRECKS AND DISASTERS



OUT OF THE THIRTY-MILE AND DOWN THE LEWIS NINETY MILES, THROUGH HELL'S GATE TO FORT SELXIRX. THE CONFLUENCE OF THE LEWIS AND PELLY RIVERS AT FORT SELXIRX FORM THE YUKON RIVER



A BIRD SEVE VIEW OF DAWSON


.35 MILES BELOW FORT BELKIRK IS THE DOWN OF DAWSON WHOSE HISTORY DATES FROM THE SUMMER OF 396 WHEN THE FIRST CABING WERE BUILT IN THE FALL OF 1897 THE FIRST OF THE RUSH ARRIVED AND CONTINUED THROUGH THE SUMMER OF 398. THE TOWN HAS HAD A MARVELOUS DROWTH AND IS CONSIDERED WOOD FOR MANY MORE YEARS TO COME



THREE TIMES FIRE HAS DESTROYED THE BUSINESS PORTION OF DAWSON



SUN DOGS -- MINIATURE SUNS OF RAINBOW BRILLIANCY DUE TO THE REFRACTION OF THE SUNLIGHT BY THE FROST CRYSTALS IN THE AIR



THE GOVERNMENT BUILDINGS IN DAWSON



THE A. E. CO. DEPARTMENT STORE




A SEMI-TROPICAL SUMMER WITH NIGHTLESS DAYS IS CLOSELY FOLLOWED BY A SHORT AUTUMN. THEN A LONG WINTER COLD AND DARK




THE LAST SELPPERS TO ARRIVE



PANORAMAS OF DAWSON



STREET SCENES IN DAWSON



THE FIRST CABINS WERE UNIQUE - DISPLAYING THE INVENTIVE GENIUS OF THEIR BUILDERS





THE COLDEST DAY - 68° BELOW ZERO - JANUARY 16, 1901



THE NORTHERN LIGHTS IN OCTOBER, 1900



THE TRIP DOWN THE YUKON IS ONE NEVER TO BE FORGOTTEN



MANY COME OUT OVER THE ICE IN WINTER



IN WINTER THE MOON PLAYS A VERY IMPORTANT PART IN FURNISHING LIGHT — THE MOONLIGHT IS REFLECTED AND INTENSIFIED BY THE WHITE CRYSTAL SNOW TO SUCH AN EXTENT AS TO PERFECTLY ILLUMINATE THE ENTIRE LANDSCAPE



PHOTOGRAPHS BY MOONLIGHT ARE VERY SUCCESSFULLY TAKEN UNDER THESE CONDITIONS



THE "PULLMAN" OF THE YUKON



STAKING A CLAIM IS ONE OF THE ARTS PECULIAR TO THE YUKON




MANY COMFORTS ARE ENJOYED IN THE DAWSON HOMES



A MINER'S CABIN



MINING ON HUNTER CREEK



DAWSON FROM ACROSS THE YUKON



PLEASURES OF SUMMER



THE SOCIETY EVENT OF THE YEAR - ST. ANDREW'S BALL



ALL PLACER GOLD IS RECOVERED FROM THE GRAVEL BY SLUICING



IN KLONDIKE, PREPARATORY TO SLUICING, THE GRAVEL IS MINED FROM THE CREEK BOTTOMS AND HIGH BENCHES-THE YEAR AROUND THE GROUND IS FROZEN AND MUST BE THAWED




THAWING WITH FIRES WAS THE FIRST METHOD USED




STEAM HAS BEEN ADAPTED TO MINING AND NOW IS ALMOST IN UNIVERSAL USE, BEING MORE ECONOMICAL




THE GOLD RUNS IN STREAKS THROUGH THE CREEK AND THE SUCCESSFUL MINER FOLLOWS THE "PAY-STREAK."




THIS UNDERGROUND MINING IS CALLED "DRIFTING"




THE OLD VERSUS THE NEW METHOD - WITH AND WITHOUT MACHINERY



MINING ON THE HIGH BENCH, WHICH IS A REMNANT OF THE PRE-GLACIAL VALLEY - ELDORADO AND BONANZA CREEKS REPRESENT POST GLACIAL GORGES



"ROCKING" - A METHOD OF WASHING GOLD WHERE WATER IS SCARCE



THE GOLD PAN IS SYMBOLICAL WITH PLACER MINING AND IS INDISPENSABLE IN TESTING THE VALUE OF GRAVEL



IN THIS COUNTRY WHERE DOGS ARE HORSES AND "DRIED FISH" HAY, MAN AND HIS CANINE FRIEND ARE INSEPARABLE -THE DOGS WORK IN THE HARNESS IN WINTER AND PACK ON THEIR BACKS IN SUMMER




ONE WHO LOVES THE GETTING OF GOLD

ONE WHO ENJOYS THE COLD



"NO PAY"-SUCH WAS THE LUCK OF MANY, THE FEW WERE FORTUNATE



"ABANDONED, AFTER MONTHS OF LABOR, SLIDING OUR OUTFIT ON THE TESLIN TRAIL"



MODES OF TRAVEL ARE NOT THE EASIEST IN A NEW COUNTRY



THE INDIANS TRADE THEIR GOOD FURS FOR INFERIOR GAY CALICOES AND PREFER CANNED GOODS TO THEIR GAME




THE INDIAN GRAVES RESEMBLE MINIATURE VILLAGES




THE ROAD HOUSES SCATTERED ALL OVER THE YUKON DO AWAY WITH MANY HARDSHIPS




THE NORTHWEST MOUNTED POLICE PRESERVE PERFECT ORDER



NEW DISCOVERIES IN NOME ATTRACTED MANY FROM DAWSON




IN WINTER QUARTERS



THE MAMOUTH (ELEPHAS PRIMIGENIOUS) FOUND IN THE RECENT GRAVELS



A PROSTV MORNING





IN A MOOSE COUNTRY




IN THE FOOT-HILLS OF THE ROCKY MOUNTAINS



16 AND 17 ELDORADO



44, 45 AND 46, BELOW DISCOVERY, ON BONANZA CREEK



SNAPSHOT OF A FLOCK OF PTARMIGANS



SOMETHING TO EAT AND A PLACE TO SLEEP



A CARIBOO HUNT



THE ROTARY SNOW PLOW ON THE SUMMIT OF THE WHITE PASS AND YUKON ROUTE



INDIANS FROM THE MCKENZIE RIVER - THROUGHOUT THE YUKON THERE ARE MANY TRIBES OF INDIANS



THE INDIANS LIVE IN VILLAGES IN WINTER AND SPEND THEIR TIME HUNTING AND FISHING, OFTEN GOING A HUNDRED MILES AWAY TO HUNT



IN LOOKS THE YUKON INDIANS RESEMBLE THE ASIATICS - THEIR LANGUAGE IS ENTIRELY DIFFERENT



THE YUKON VALLEY CAN GROW FINE GARDEN STUFF

HALF TONES BY BOLTON & STRONG SAN FRANCISCO PRESS OF H. S. CROCKER COMPANY SAN FRANCISCO

2

J _____



• .

